ELEVENTH REPORT TO THE GOVERNOR AND GENERAL ASSEMBLY

Regarding the Progress of the

DELAWARE WATER SUPPLY COORDINATING COUNCIL

Estimates of Water Supply & Demand for Kent County and Sussex County through 2030



June 14, 2011

Prepared by the

Delaware Department of Natural Resources and Environmental Control Division of Water

Delaware Geological Survey

University of Delaware Institute for Public Administration – Water Resources Agency









STATE OF DELAWARE DEPARTMENT OF NATURAL RESOURCES AND ENVIRONMENTAL CONTROL 89 Kings Highway Dover, Delaware 19901

OFFICE OF THE SECRETARY PHONE: (302) 739-9000 FAX: (302) 739-6242

June 1, 2011

The Honorable Jack Markell Governor, State of Delaware Legislative Hall Dover, Delaware 19901

146th General Assembly Legislative Hall Dover, Delaware 19901

Dear Governor Markell and Members of the 146th General Assembly:

I have the distinct pleasure of forwarding to you the latest draft progress report of the Delaware Water Supply Coordinating Council (WSCC), regarding *Estimates of Water Supply & Demand for Kent County and Sussex County through 2030.*

This is the eleventh report issued by the WSCC and is a summary document that highlights the ongoing work on updating the water supply and demand plans for Kent and Sussex Counties. The expected release date for the completed report is at the end of this calendar year, and the report is approximately 70% complete.

The forthcoming report will provide inventories of ground-water supplies in the two counties based on new research by the Delaware Geological Survey (DGS) and projected water demands for all major water users to year 2030. The production schedule is very timely as the latest census figures can be employed to provide the most accurate baseline for the projections. This will form an invaluable tool for municipal utilities, industries, agricultural interests, and all offices involved with water resources planning.

Also of note is the activity being undertaken at the recommendation of the WSCC on ground-water resources in southern New Castle County. Resource information in that area is sparse, and the WSCC saw an important need to expand the monitoring network to better assess the quality and quantity of the resource south of the canal to the Kent County line. DGS is conducting this work, and it is the first of three proposed phases with this one being reactivation of several idled observation wells. These wells soon will be used to collect water-level data and establish a long-term database on the condition of the aquifers in this future growth area.

Delaware's Good Nature depends on you!

Governor Markell Members of the 146th General Assembly June 1, 2011 Page 2

Additionally, I wish to announce that Kathleen M. Stiller, Director of the Division of Water, will be DNREC's designee on the Water Supply Coordinating Council, serving along with alternate representative, Stewart Lovell, Manager of the Water Supply Section.

As always, please do not hesitate to contact me at 739-9000 or Ms. Stiller at 739-9949.

Sincerely,

Collin P. O'Mara Secretary

Attachment: Report

cc: Gerald Kauffman, WRA John Talley, DGS Kathy Stiller, DNREC Stewart Lovell, DNREC

SL:jf

Eleventh Report to the Governor and General Assembly Regarding the Progress of the Delaware Water Supply Coordinating Council Estimates of Water Supply & Demand for Kent County and Sussex County through 2030 June 14, 2011

Purpose and Scope

In July 2009, Governor Jack Markell signed Senate Bill 72 passed on June 24, 2009 by the House of the 145th General Assembly that reauthorized the Delaware Water Supply Coordinating Council to develop water supply and demand plans for Kent County and Sussex County through 2030 and extended the authority of the WSCC to January 1, 2016.

This *Eleventh Report to the Governor and General Assembly* provides a progress report on work completed to date by the Delaware Water Supply Coordinating Council regarding assessments of water supply and demand in Kent County and Sussex County through 2030 including:

- Groundwater availability and hydrogeology
- Groundwater quality
- Water allocations and water supply
- Existing and future water demands.

Previous reports from the Delaware Water Supply Coordinating Council are posted at www.wra.udel.edu.

The purpose of this investigation is to provide an assessment of water resources in Kent and Sussex counties and evaluate groundwater availability, historic/current water use, water allocations, and projections of future water requirements through 2030. This work is designed to address anticipated increases in water demands and provide information to support implementation of programs and policies in management, development, conservation, and protection of the State's water resources.

Challenges in conducting this assessment of water supplies in Kent and Sussex counties include:

- 1- Delaware's population is expected to continue to grow with a projected increase of 32,795 and 75,566 people in Kent and Sussex counties, respectively, by 2030 (DPC 2010). Water demand will increase with population growth as will the wastewater flow that must be treated and discharged to either surface water or groundwater.
- 2- Changes in land use may negatively influence the availability of clean water raising questions whether Delaware residents can afford the cost of cleanup and treatment. Contamination resulting from human activities (nutrients, chlorides, hydrocarbons) and natural substances (arsenic, iron, chlorides, etc.) may reduce the availability of water.
- 3- Irrigated cropland is expected to increase, especially during periods of drought. Although cropland in Kent and Sussex counties decreased from 398,000 acres in 2002 to 380,860 acres in 2007, the amount of irrigated cropland increased from 94,000 acres in 2002 to 101,851 acres by 2007 (USDA 2009). This increasing trend in irrigated cropland is expected to continue with an accompanying significant increase in irrigation water use.

On December 3, 2009, the WSCC approved a work plan for a subcommittee to prepare a report that estimates water supply and demand in Kent and Sussex counties through 2030.

The WSCC plans to prepare a draft report for review by Kent County and Sussex County governments and water purveyors in October 2011 and submit a final report to the Governor and General Assembly in March 2012 in accordance with the following schedule.

Schedule Estimates of Water Supply & Demand for Kent County and Sussex County through 2030

Task	Milestone
Draft report for WSCC review 2 nd draft report to WSCC Final draft report to WSCC 12 th Report to Governor and General Assembly	Oct 2011 Dec 2011 Jan 2012 Mar 2012
 Delaware Water Supply Coordinating Council (UDWRA) Introduction Purpose and Scope Role of Delaware Water Supply Coordinating Council Acknowledgments Drought Operating Plan 	Jul 2011
 2. Demographics/Comprehensive Plans (UDWRA) 2.1. Land Use/Zoning 2.2. Population 2.3. Housing Units 2.4. Watersheds 2.5. Comprehensive Plans 2.6. Water Supply Service Areas (CPCN) 2.7. Interconnected Water Systems map 	Aug 2011
3. Hydrogeology and Groundwater Availability (DGS)3.1. Hydrogeology	Sep 2011
 4. Water Quality (UDWRA, DNREC, DGS, DPH) 4.1. Existing Water Quality 4.2. Source Water Protection 	Sep 2011
 5. Water Supply (DNREC) 5.1. Allocated Water Users Public community wells, over 50,000 gpd (water utilities/community systems) Public non-community systems (nontransient/transient wells) Irrigation wells (farms, golf courses, nurseries, wastewater reuse) Self supplied industry wells 5.2. Individual Domestic Wells 5.3. Public Non-Community Systems (not allocated) 	Sep 2011
 6. Existing Water Demands (UDWRA) 6.1. Public Water Demands 6.2. Individual Domestic Wells 6.3. Irrigation Water Demands 6.4. Comparison with Wastewater Flows 6.5. Finished Water Storage/Fire Flow Demands 	Aug 2011
 7. Future Water Demands (UDWRA) 7.1. Future Public Water Demands 7.2. Future Irrigation Demand 7.3. Effect of Climate Change 	Sep 2011

Delaware Water Supply Coordinating Council

In July 2009, Governor Markell signed SB 72 passed in June 2009 by the 145th General Assembly that reauthorized the Water Supply Coordinating Council until January 1, 2016. In August 2003 Governor Minner signed HB 203 that reauthorized the WSCC to January 1, 2010 and expanded the WSCC to include statewide representation. In July 2000, Governor Carper signed House Bill 549 that formed the WSCC and appointed the DNREC, DGS and UDWRA as technical advisors and designated UDWRA as Temporary Water Coordinator. The mandate of the WSCC is to work cooperatively for water supply self sufficiency in Delaware. The Secretary of DNREC (or designee) serves as Chair. The Council may designate new members and establish subcommittees to address water supply issues. The law appointed the following members of the WSCC.

- Office of the Governor
- Secretary of the Delaware Department of Natural Resources & Environmental Control (Chair)
- Secretary of the Department of Public Safety
- Secretary of the Delaware Department of Agriculture
- Executive Director of the Public Service Commission
- Director of the Delaware Emergency Management Agency
- Director of the Delaware Geological Survey
- Director of the Delaware Division of Public Health
- Public Advocate
- Director of the University of Delaware Water Resources Agency
- Executive Director of the Delaware River Basin Commission
- New Castle County Executive
- Artesian Water Company
- City of Newark
- City of Wilmington
- New Castle Municipal Services Commission
- Tidewater Utilities, Inc.
- United Water Delaware
- New Castle County Chamber of Commerce
- Delaware State Chamber of Commerce
- Delaware Nursery and Landscape Association
- Delaware Grounds Management Association
- Delaware State Golf Association
- Delaware Nature Society
- Coalition for Natural Stream Valleys
- New Castle County Civic League
- Kent County
- Sussex County
- Public Water Supply Utility in Sussex County Association of Towns (SCAT)
- Public Water Supply Utility in League of Local Governments, Kent County
- Delaware Rural Water Association
- National Association of Water Companies, Delaware Chapter (not represented in NCC)
- Local Chamber of Commerce in New Castle County
- Local Chamber of Commerce in Kent County
- Local Chamber of Commerce in Sussex County
- Delaware Farm Bureau
- Center for Inland Bays
- State Fire Marshal
- Delaware State Climatologist

Demographics

Population growth and conversion of open land to urban/suburban uses are projected to increase demand for drinking water in Kent County and Sussex County with accompanying increases in wastewater flow.

Population: The population of Kent and Sussex Counties was 357,003 in 2010 and may increase by 30% to 465,364 by 2030 (DPC 2010). The Kent County population may increase 20% from 160,058 in 2010 to 192,853 by 2030. Sussex County population may increase 38% from 196,945 in 2010 to 272,511 by 2030 (Figures 1 and 2).

Land Use: In 2007, Kent and Sussex counties were covered by 43% agriculture, 37% forest/wetland/open space, 15% urban/suburban, and 4% open water (Figure 3). By 2030, population projections indicate 52,474 dwelling units may replace rural land in the two counties, thus increasing urban/suburban land by 33%.

Comprehensive Plans: The Kent County Comprehensive Plan (2008) reports 121,779 people or 76% of the population are served by public water systems with estimated water demand of 18.3 mgd. The Sussex County Comprehensive Plan (2008) indicates normal public water demand is 17.7 mgd, projected to 42.2 mgd by 2025.

Public water supply service areas: The Public Service Commission has approved the following Certificates of Public Convenience and Necessity (CPCN) to provide public water service in Kent and Sussex counties:

Kent County

Artesian Water Company Camden –Wyoming Clayton Dover Felton

Sussex County

Artesian Water Company Bethany Beach Blades Bridgeville Dagsboro Delmar Frankford Georgetown Frederica Harrington J.H. Wilkerson & Son Magnolia Milford

Greenwood J.H. Wilkerson & Son Laurel Long Neck Water Millsboro Milton Milford Pickering Beach Water Smyrna Tidewater Utilities

Rehoboth Beach Seaford Selbyville Sussex County Sussex Shores Tidewater Utilities Lewes BPW

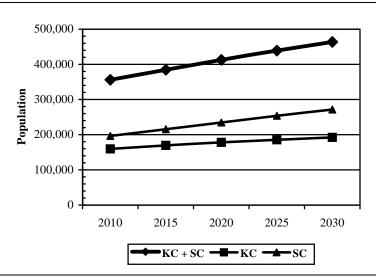


Figure 1. Projected population growth in Kent County and Sussex County, 2010-2030 (DPC 2010)

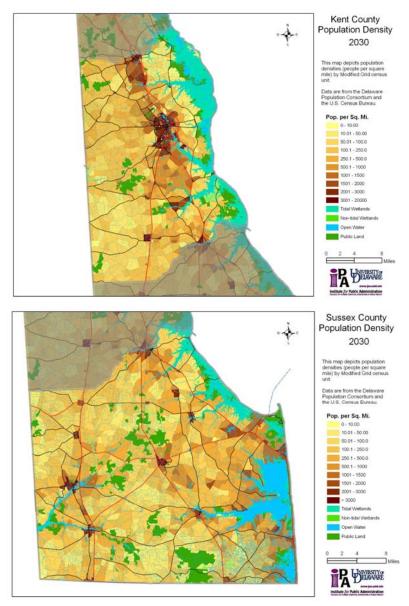


Figure 2. Population density projections in Kent County and Sussex County by 2030

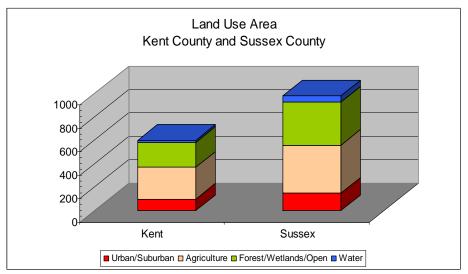


Figure 3. Land use (sq mi) in Kent County and Sussex County, 2007

Hydrogeology and Ground-Water Availability

Groundwater is an essential natural resource and the sole source of drinking water in Kent and Sussex counties. The Delaware Geological Survey is conducting an assessment of hydrogeology and ground-water availability in Kent and Sussex counties. Aquifers in Kent County and Sussex County have groundwater availability to provide 0.5 to 0.7 million gallons per day (mgd) per square mile based on current recharge rates. Figure 4 depicts the major water supply aquifers in Kent County and Sussex County including the Columbia (surficial), Rancocas, Piney Point, Cheswold, Federalsburg, Frederica, Manokin, Pocomoke/Ocean City formations. Figure 5 illustrates groundwater recharge potential areas in the two counties as defined and mapped by the DGS.

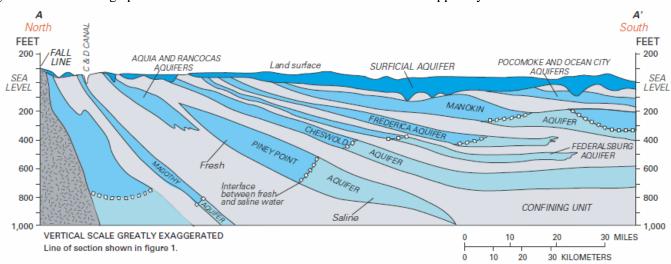


Figure 4. Coastal Plain aquifers in Delaware (DGS and USGS)

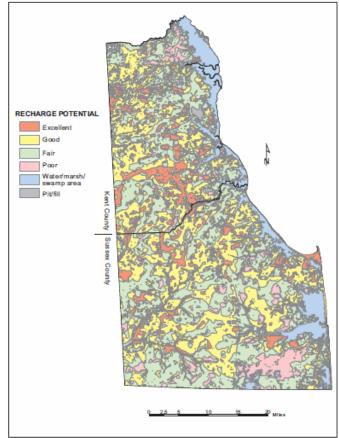


Figure 4. Recharge potential map of Kent and Sussex counties. Map compiled from data of Andres et al. (2002).

Figure 5. Recharge potential map in Kent and Sussex counties (DGS)

Water Quality

Studies prepared for the U.S. Geological Survey (1986, 1992, 1993, 2002, 2004, 2010), Delaware Geological Survey (1970, 1971, 1972, 1991, 2008), Delaware Division of Public Health (2009, 2010), and Delaware DNREC (1980) were reviewed to evaluate groundwater quality in Kent County and Sussex County. *Note: Public systems are required to treat raw water to meet EPA safe drinking water standards before water reaches the tap. Modern laboratories now detect chemicals at minimum detection limits that are far below safe drinking water standards.*

Chlorides: Groundwater high in chlorides and sodium may affect people with high blood pressure. High chlorides above the EPA standard (250 mg/l) are found in scattered shallow wells along Delaware Bay and Atlantic Ocean.

Nitrogen: High nitrogen levels above the 10 mg/l drinking water standard are thought to be a possible link to blue baby syndrome. Analysis of N levels in the shallow water table in Kent and Sussex counties indicate:

- 23% of wells in coastal Sussex County had nitrates above the 10 mg/l drinking water standard in 1991.
- One of 30 samples contained nitrite + nitrate above the 10 mg/l EPA drinking water standard in 2002.
- Nitrates were widespread in the surficial aquifer on the Delmarva Peninsula of Del., Md., and Va. in 2004.
- Nitrates were detected in 3 of 4 individual wells, 18% of wells exceeded the drinking water standard in 2008.
- Nitrogen levels have remained constant and did not increase or decrease between 2000 and 2008.

Volatile Organic Compounds: VOCs such as chloroform, tetrachloroethene, and methyl tert-butyl ether (MTBE) are suspected cancer-causing compounds detected in low levels but rarely above EPA drinking water standards.

- In 2002, 34 VOCs were detected in at least 1 of 30 wells. No wells exceeded EPA drinking water standards.
- In 2008, VOCs were detected in 75% of 200 shallow domestic wells. Just 2% of wells exceeded EPA standards.
- Just 7 of 31 VOCs had levels greater than 1 ug/l in 2010. All VOCs were below drinking water standards.

Pesticides: Low levels of pesticides were detected in Delaware shallow aquifers at detections less than EPA drinking water standards. Pesticides in high amounts above drinking water standards can be toxic to humans.

- Pesticides were detected in at least 1 of 30 samples in 2002, all less than EPA drinking water standards.
- Low levels of herbicides were detected in Delmarva Peninsula shallow aquifers in 2004.
- At least one pesticide was detected in 29 of 30 wells but levels did not exceed drinking water standards in 2010.

Radionuclides: Naturally occurring radon and radium are present at low levels in Delaware shallow groundwater that rarely exceed proposed EPA drinking water standards. High radon levels have been linked to lung cancer.

- Radon was detected in 10 wells in 2002. One well exceeded the proposed EPA standard of 300 picocuries/liter.
- Radium and radon were detected in 9 wells in 2010. No samples exceeded proposed EPA standards.

Public Drinking Water Annual Compliance Report: Of 486 public water systems, the Delaware Division of Public Health reported 15% of systems recorded a violation mostly due to high nitrate or bacteria levels in 2009.

Emerging Contaminants: The EPA is considering setting drinking water standards on emerging contaminants such as drugs and personal care chemicals that have been detected in very low levels in surface water and groundwater. In 2008 and 2009, a report for the Delaware Division of Public Health found:

- 17 drugs and personal care chemicals were detected in 55% of public water supply systems.
- At least 17 different drugs were detected in 101 treated and untreated water supplies.
- At least 95 farm wells had detected 14 compounds.

Source Water Protection: In accordance with the Delaware Source Water Protection Law of 2001:

- Source water protection ordinances were adopted by 9 governments in Kent County: Smyrna, Cheswold, Dover, Wyoming, Camden, Frederica, Harrington, Milford, and Kent County, and 9 governments in Sussex County: Sussex County, Milford, Lewes, Bridgeville, Georgetown, Seaford, Millsboro, Laurel, and Selbyville.
- Clayton and Milton are currently developing their ordinances.
- Source water assessments at 65 public systems in Kent and Sussex counties indicate untreated water exceeded standards for iron and manganese in 20% of systems, VOCs in 3% of systems, and bacteria in 2% of systems.

Water Supply

The Delaware DNREC is tabulating water allocations in Kent and Sussex counties in these sectors:

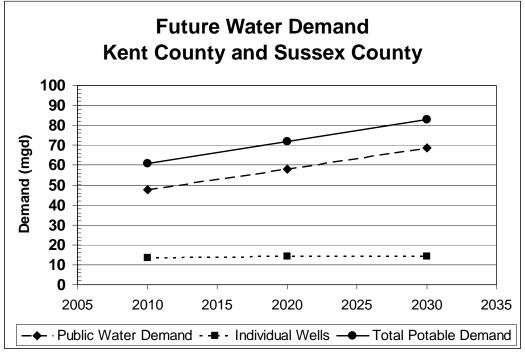
- Public community wells, public transient/nontransient wells, self-supplied non-community wells
- Individual domestic wells
- Industrial wells
- Non-potable water supplies such as farm, nursery and golf course irrigation wells.

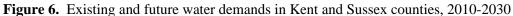
Water Demand

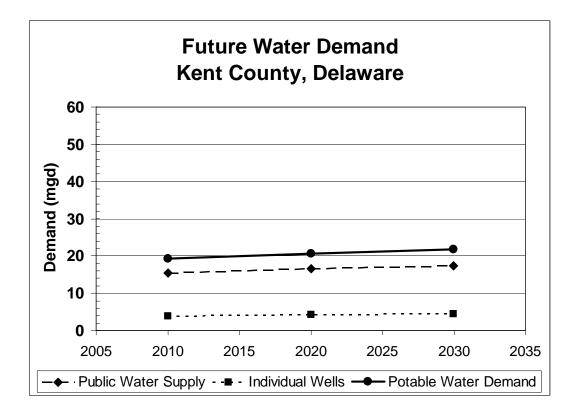
The University of Delaware Water Resources Agency is working with water purveyors to estimate existing and future water demands in Kent and Sussex counties. Preliminary analyses indicates potable water demands in Kent and Sussex counties may increase from 61 mgd in 2010 to 83 mgd by 2030 based on population growth (Table 1 and Figure 6). Public water demand in Kent and Sussex counties may increase from 47 mgd in 2010 to 68 mgd in 2030 (Figure 7). Individual domestic well demand may increase from 13 mgd in 2010 to 14 mgd by 2030. Figures 8 and 9 map peak day public water demand in the two counties in 2010.

Table 1. Future potable water demand in Kent Cour	inty and Sussex County, 2010-2030
---	-----------------------------------

County	2010	2020	2030
Kent County	19.3	20.7	21.7
Public Water Demand	15.4	16.5	17.4
Individual Wells	3.9	4.2	4.3
Sussex County	41.7	51.3	61.3
Public Water Demand	32.2	41.3	51.3
Individual Wells	9.5	10.0	10.0
Kent County and Sussex County	61.0	72.1	83.0
Public Water Demand	47.6	58.0	68.6
Individual Wells	13.4	14.1	14.4







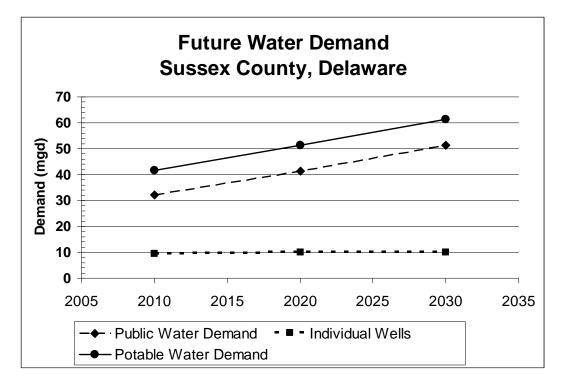


Figure 7. Existing and future water demand in Kent County and Sussex County, 2010 - 2030 (preliminary based on current available water demand data)

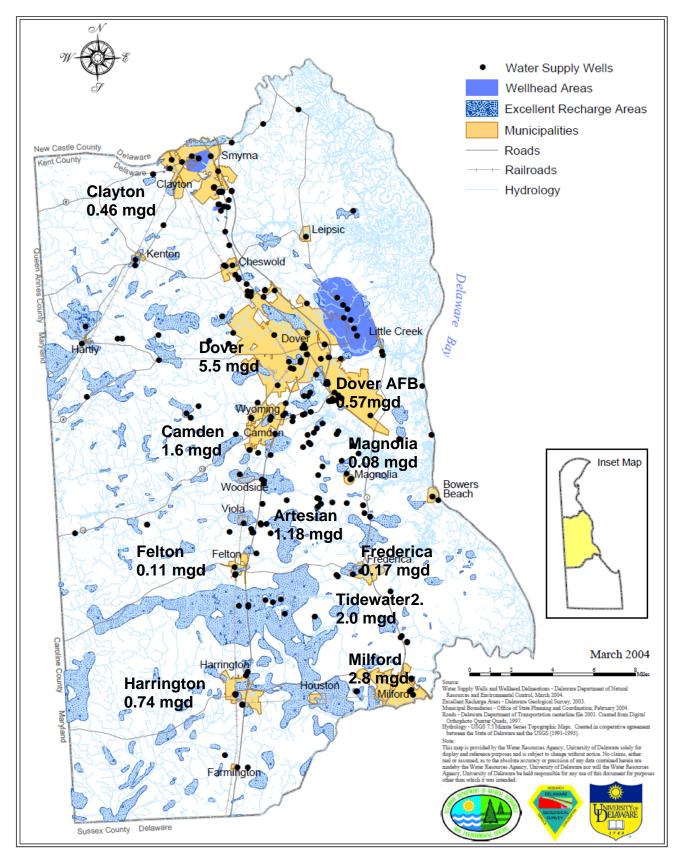


Figure 8. Peak day public water demand in Kent County, 2010

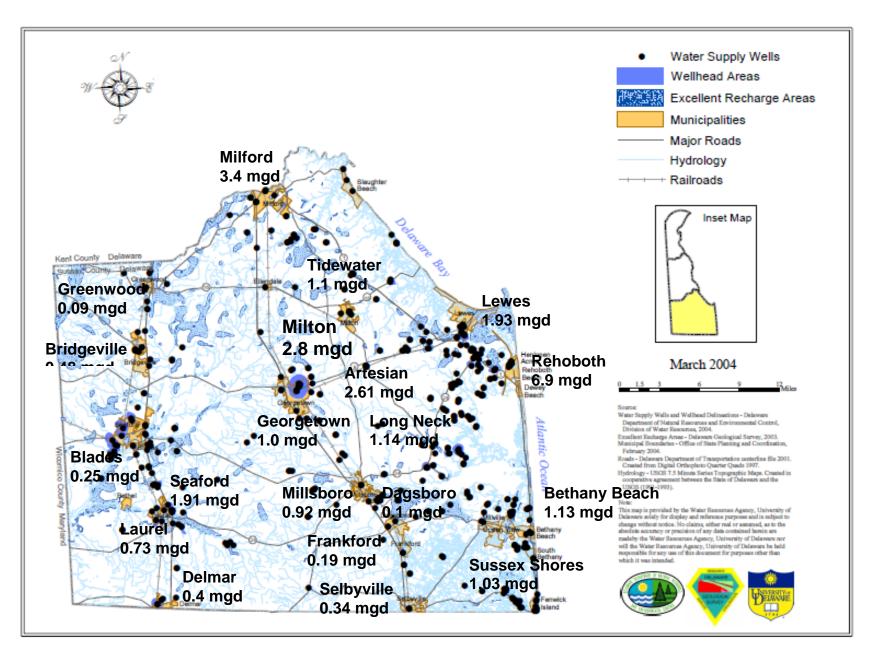


Figure 9. Peak day public water demand in Sussex County, 2010

References

Andres, A. S., 1991. Results of the coastal Sussex County, Delaware ground-water quality survey. Delaware Geological Survey Report of Investigations No. 49. 28 pp.

Cabe Associates, 1980. Assessment of the presence of synthetic organic compounds in Delaware's sources of water supply. Prepared for Delaware Department of Natural Resources and Environmental Control. 15 pp.

Delaware Department of Natural Resources and Environmental Control and University of Delaware Water Resources Agency, 1998. Delaware source water protection program report.

Delaware Division of Public Health, 2009. Public drinking water annual compliance report and summary. Dover, Delaware. 24 pp.

Delaware Division of Public Health, 2010. Emerging contaminants in Delaware water supply. Dover, Delaware. 24 pp.

Delaware Population Consortium, 2010. Delaware population projections, October, 2010.

Denver, J. M., 1993. Herbicides in shallow ground water at two agricultural sites in Delaware. Delaware Geological Survey Report of Investigations No. 51. 28 pp.

J. C. Miller, 1972. Nitrate contamination of the water-table aquifer in Delaware. Delaware Geological Survey Report of Investigations No. 20.

Kent County, 2008. Kent County comprehensive plan. Dover, Delaware.

Pellerito, V., M. P. Neimeister, E. Wolff, and A. S. Andres, 2008. Results of the domestic water-quality Survey. Delaware Geological Survey. Open File Report No. 48. 50 pp.

Reyes, B., 2010. Occurrence and distribution of organic chemicals and nutrients and comparison of waterquality data from public drinking-water supplies in the Columbia Aquifer in Delaware, 2000-08. U. S. Geological Survey with Delaware DNREC and Delaware Geological Survey. Report 2010-5206. 76 pp.

Sussex County, 2008. Sussex County comprehensive plan update. Georgetown, Delaware.

U. S. Department of Agriculture, 2009. 2007 census of agriculture. United States summary and state data, updated December 2009.

U. S. Geological Survey, 1986. National water summary 1986, ground-water quality: Delaware. USGS Water-Supply Paper 2325. 199-204.

U.S. Geological Survey, 1992. Are fertilizers and pesticides in the ground water? A case study of the Delmarva Peninsula, Delaware, Maryland, and Virginia. USGS Circular 1080. Reston, Virginia. 15 pp.

U.S. Geological Survey, 2002. Occurrence and distribution of selected contaminants in public drinkingwater supplies in the surficial aquifer in Delaware. Open File Report 01-327. Baltimore, Maryland. 62 pp.

U.S. Geological Survey, 2004. Water quality in the Delmarva Peninsula, Delaware, Maryland, and Virginia, 1999-2001. USGS Circular 1228. Dover, Delaware. 30 pp.

Woodruff, K. D., 1970. General ground-water quality in freshwater aquifers of Delaware. Delaware Geological Survey Report of Investigations No. 15. 22 pp.